


Construction Work
FOR A1A COMPLETE STREETS AND UNDERGROUNDING
OF OVERHEAD UTILITIES
Hollywood Boulevard to Sheridan Street

February 2, 2022

SR A1A Prior to FDOT RRR






SR A1A as of December 2016 – Looking North


SR A1A Current Conditions





CRA Complete Streets/Undergrounding





Proposed Improvements

Geographical Area and Scope of work







- ☐ Undergrounding of overhead utilities (FPL, Comcast, AT&T, Hotwire, Crown Castle, others)
- ☐ Landscaping along both sidewalks and medians
- ☐ Pedestrian lighting both sidewalks
- □ Decorative pavement on the west side of A1A to match east side of A1A
- New traffic signal at Garfield Street with pavement marking and signage
- ☐ 3 Conduits for future traffic signals (Nebraska, Carolina, Scott)







- □ October 6, 2021: Board Approval of GMP
- □ October 21, 2021: Executed Contract
- □ November 17, 2021: Issuance of Notice to Proceed, effective January 17, 2022.
- □ October 26, 2021: Issuance of Payment and Performance Bond
- □ November 2021: Shop Drawing review for long lead item material purchase
 - □ November 2021: City Permit Approval Review Process
 - □ December 6, 2021: Coffee with the Crew at Nebraska Street Parking Garage
 - □ January 17, 2022- Mobilization
 - □ January 18,2022- Utility Markings
 - ☐ January 20, 2022- Soft digging (exploratory digging) to collect below ground infrastructure information





BURKHARDT CONSTRUCTION INC. General Contractors

Sub Contractors:

Viking/Danella

Undergrounding of Utilities

Gerelco

Lighting and Signalization

Arazoza Brothers Corporation

Landscape and Irrigation

David Wayne Hardscapes, LLC

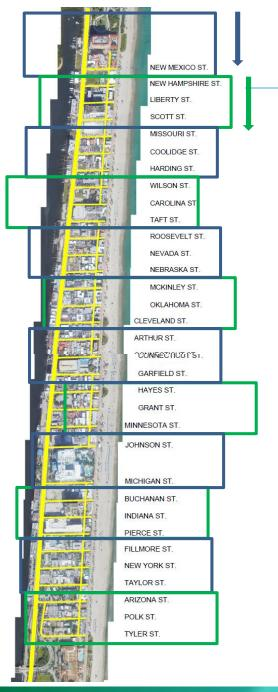
Paver Installation

Coffee with the Crew/ Public Outreach Program COMMUNITY REDEVELOPI





- ☐ Bi-Weekly e-mail blast with project updates.
- □ Bi- Weekly CRA website update
- Monthly "Coffee with the Crew" Next
 Coffee meeting scheduled for Feb 17
 - ☐ Phone contact 24/7 : (561) 659-1400
 - ☐ Coordination with HBBA and HBCA
 - □ Lane closures coordination with FDOT, Residents and Business owners



Construction Sequence North to South




ACTIVITIES TO MINIMIZE IMPACT TO RESIDENTS/ BUSINESS OWNERS:

- ☐ Close small sections of lanes in each direction at a time.
- □ Restore sidewalk to safe walkable condition at end of every workday.
- Ensure access to driveways, coordinate parking areas impacts w/ property owner.
- The lane closures will only impact 2-3 blocks at a time and construction sequence to be north to south.
- One or more subcontractors may be working concurrently.
- ☐ Sheridan Street bridge project/closures coordination with FDOT project manager and GC.

30-60-90 Look Ahead





30 Day

Exploratory digging

■ Installation of franchise utility conduits along the west side of A1A- starting on Sheridan Street North due South


Day

☐ Installation of franchise utility conduits along west side of A1A

- □ Installation of franchise utility conduits along the west side of A1A
- □ All above dates are contingent to site conditions and exploratory results

Project Cost:





Project Overview





Project Scope of Work and Timeline



TIMELINE - COMMUNITY REDEVELOPMANT AGENGY CAPITAL PROJECTS																																		
	FY 2022								FY 2023									FY 2024																
PROJECT TIMELINE	May-21 Jun-21 Jul-21	Aug-21 Sep-21	Oct-21 Nov-21	Dec-21	Jan-22 Feb-22	Mar-22	Apr-22	May-22 در	Jun-22 Jul-22	Aug-22	Sep-22	Oct-22	Nov-22	Dec-22	Jan-23	Feb-23	Mar-23	Apr-23	May-23	Jun-25	Jul-23 Aug-23	Sep-23	Oct-23	Nov-23	Dec-23	Jan-24	Feb-24	Mar-24	Apr-24	May-24	Jun-24	Jul-24	Aug-24	Oct-24
A1A Complete Streets & Undergrounding of Overhead Utilities	Bidding and GMP Negotiation	Boar		ution				Co	nstru	Activities										FI	PL H	^P L Hookup						Project Closeout						

- Undergrounding of overhead utilities (FPL, Comcast, AT&T, Hotwire, Crown Castle, others)
- Landscaping along both sidewalks and medians
- Pedestrian lighting both sidewalks
- Decorative pavement on the west side of A1A to match east side of A1A

- New traffic signal at Garfield Street with pavement marking and signage. (Nebraska, Carolina, Scott)
- Maintenance of Traffic (MOT)
- Community Outreach



QUESTIONS?